









S20 High Level Policy

Webinar
APPLYING SCIENCE AND TECHNOLOGY FOR CAIR AND CLIMATE CO-BENEFITS

Determine Real world Emission Using Remote Sensing Data to support Deci Making to Promote Air Quality

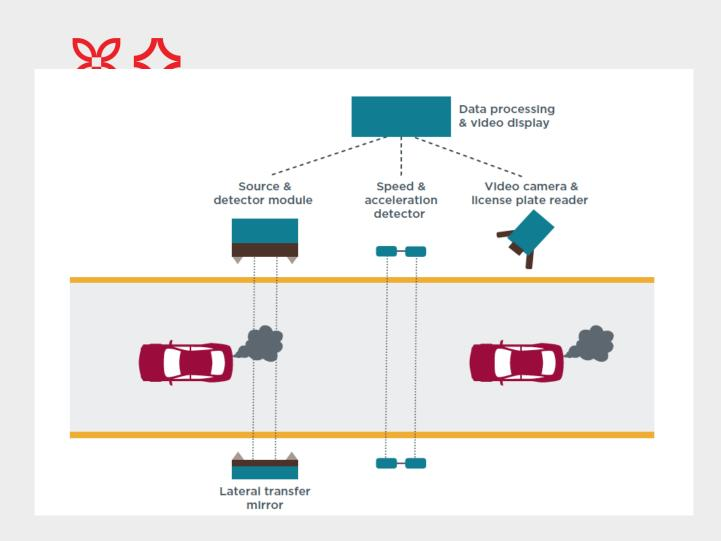
This is not an ADB material. The views expressed in this document are the views of the author/s and/or their organizations and do not necessarily reflect the views or policies of the Asian Development Bank, or its Board of Governors, or the governments they represent. ADB does not guarantee the accuracy and/or completeness of the material's contents, and accepts no responsibility for any direct or indirect consequence of their use or reliance, whether wholly or partially. Please feel free to contact the authors directly should you have queries.

Puji Lestari
Faculty Of Civil & Environmental
Engineering-ITB

Session: The role of Research and Technology for promoting Clean Air and Climate M

30 June 2022

Remote Sensing Data Collection in Jakarta (2021)









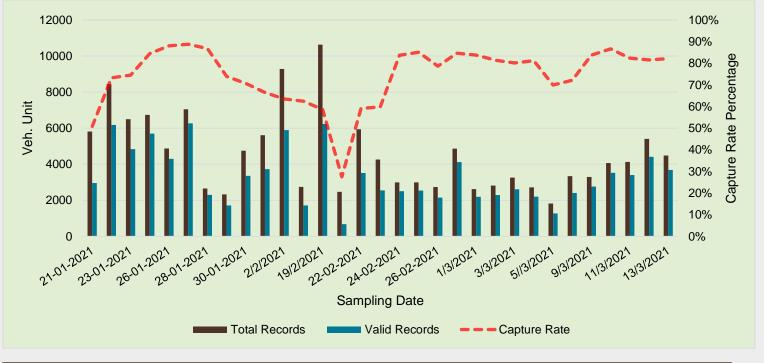
Addressed issues:

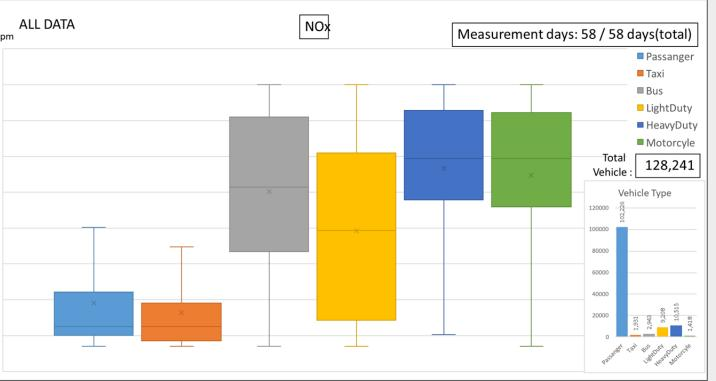
- One of key sector contributing to air pollution in Urban areas is transportation
- There is a gap in data collection (lab & on road) limited # of vehicle emission data
- Lack of inadequate & Reliable data to support decision making Remote Sensing could collect data in 0.5 s. (reliable & fast):
- Concentrations of pollutants in



Research in Jakarta supported by ICCT, collected about 187.000 vehicle emission data from 20 toll & non toll roads

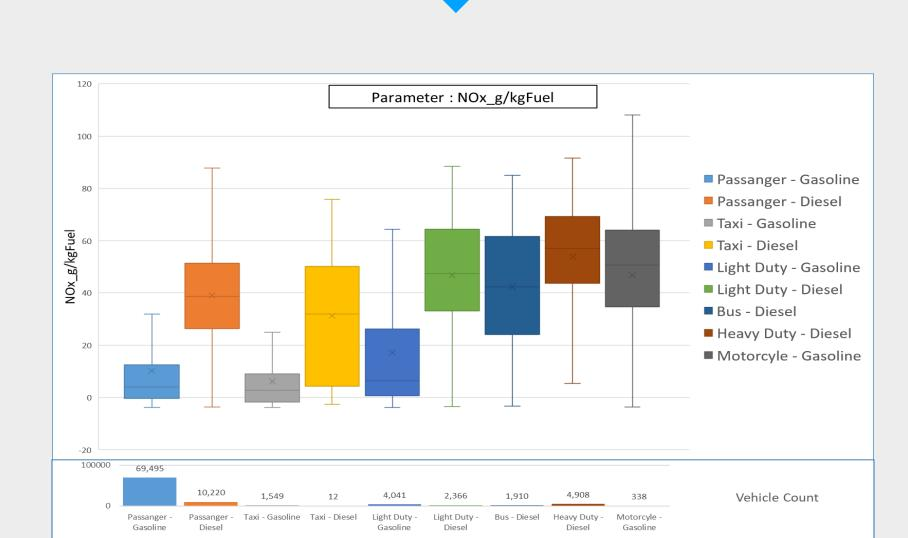
- High Capture rate 70-85%
- Identify individual Low and high Emitter
- Generating real world Emission Factors
- Identify current fleet
- Track technology effectiveness

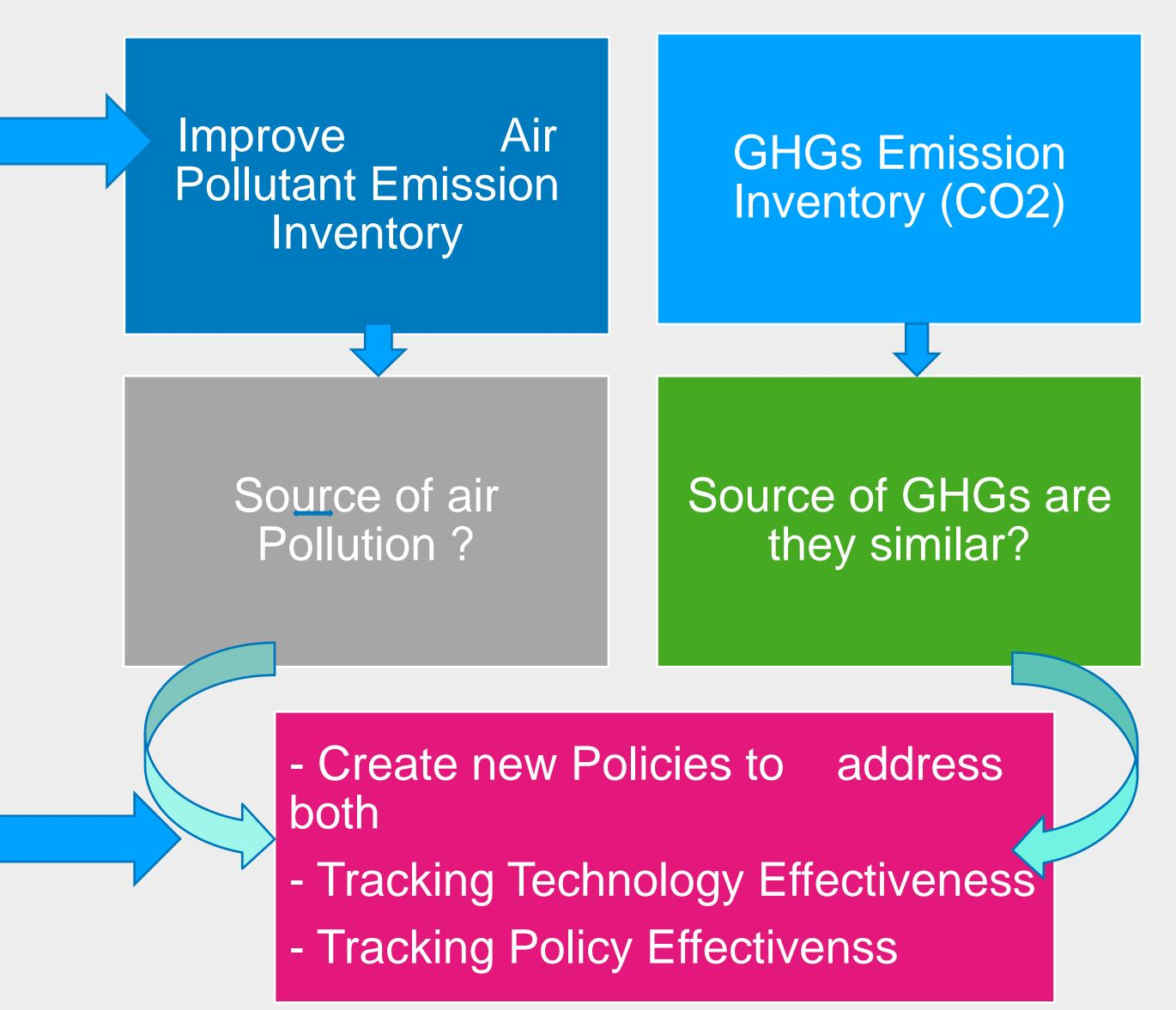




ROLE OF REMOTE SENSING DATA TO SUPPORT DECISION MAKING

Remote Sensing Data-Determine Real world Emission





Remote sensing data can be used to provide significant information to policy makers to Reduce Air pollution & GHG Emission from transport sector

ThankYou