

Development of Integrated Farming System in Upland Areas (UPLAND)

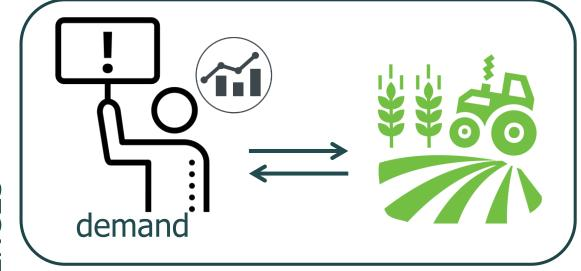
Anissa Lucky Pratiwi, Country Programme Officer

Jakarta, 09 October 2019



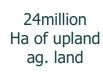














+/- 26 million

upland farmers



sloping land & poor soil quality



low productivity









MODERNIZE UPLAND FARMING

- SYNERGIZE UPLAND AND LOWLAND TO CONTRIBUTE TO NATIONAL FOOD SECURITY → COMMODITY DEVELOPMENT
- MODERNIZATION → PREVENT SOIL EROSION, IMPROVES FERTILITY
 & ADDRESS WATER SCARCITY → sustainable farming practices
 - Land Development to reduce erosion and landslide → soil and water conservation approaches
 - To be customized within district → environment referencing, topography, soil type, climate, evidence of deforestation, consideration of current & planned agricultural activity
 - Terracing, contouring, other technology for soil stabilizers, planting agro-forestry tree and shrubs (perennial horticultural crops) → technical feasibility & business plans
 - improve climate resilience and water supply → water storage



Background

DEVELOPMENT OBJECTIVES

 assist rural households to increase their incomes, food and nutritional security and resilience in targeted upland areas

TARGETS

- 30,000 HH direct beneficiaries
- 7 Provinces: Banten, West Java, Central Java, East Java, West Nusa Tenggara, North Sulawesi, and Gorontalo
- economically active smallholder farmers (men and women) in upland areas, poor and marginalized subsistence farmers, and women processors and youth

Villages were selected based on:

- (i) concentration of farmers engaged in the production of selected commodities;
- (ii) potential for agricultural intensification and market access;
- (iii) private sector engagement; and
- (iv) contiguity of project villages

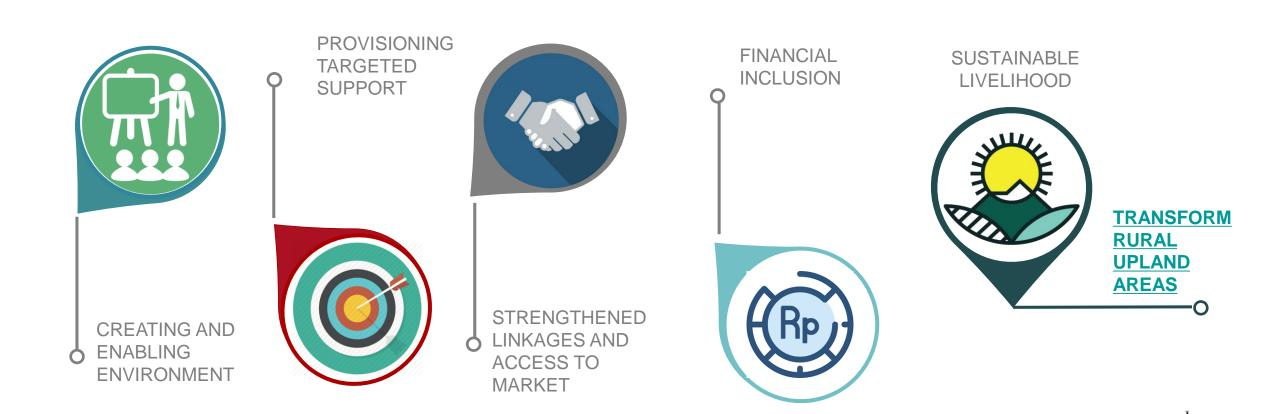




Value Proposition

IFAD

Investing in rural people



KEMENTERIAN PERTANIAN

Strategies & Approach

From Value Chain to Market System

Input suppliers

Input provision

Collectors; local service providers

Collection

Traders; private companies

Marketing



Farmers

Processing

Small & medium enterprises



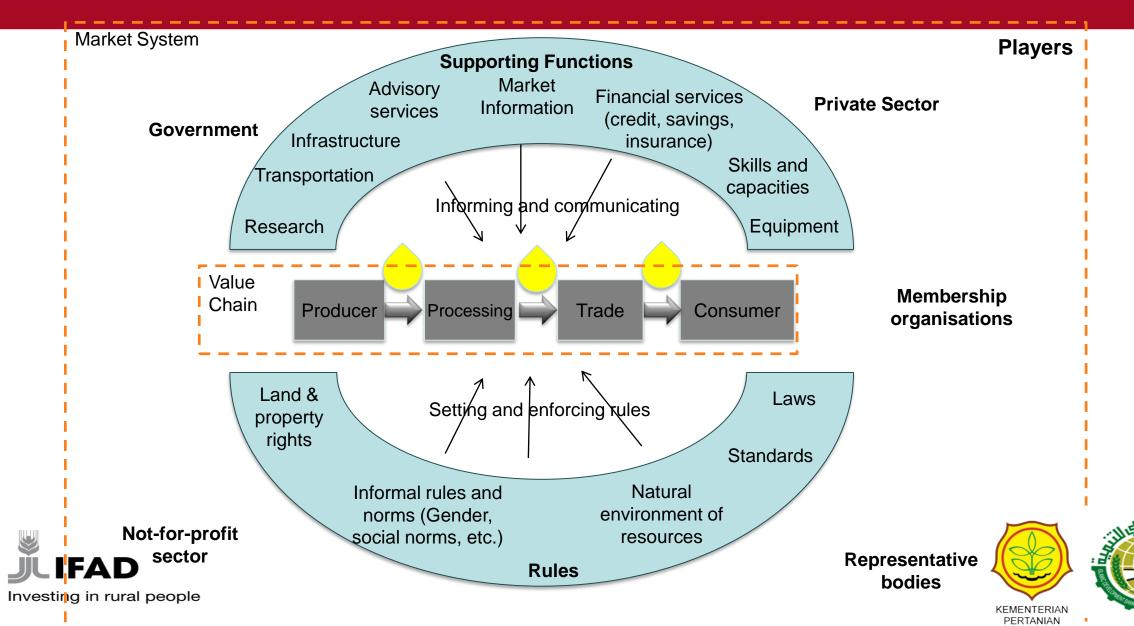
Urban and rural dwellers



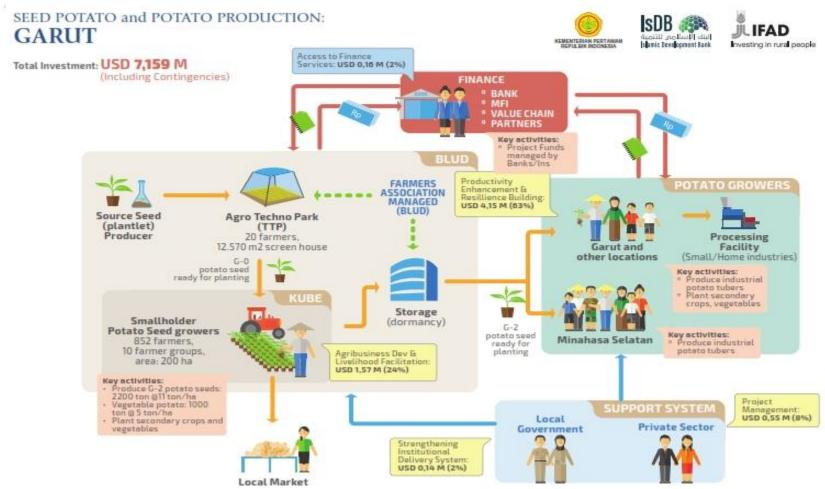




Strategies & Approach



Value Chain & Market System Development

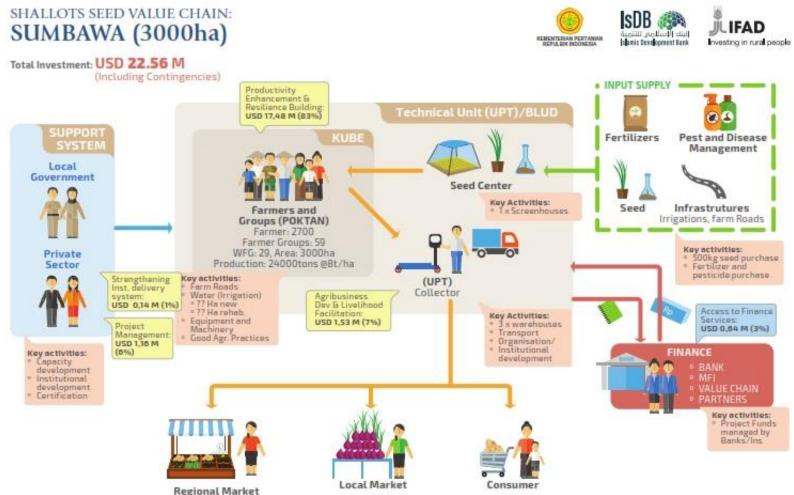








Value Chain & Market System Development







UPLAND Project Component & Activities

STRATEGIC



DEVELOPMENT



OUTCOMES



COMPONENTS

SUB COMPONENTS

Reduce poverty in Upland Areas through remunerative, sustainable and resilient livelihoods

To assist 30,000 rural households to improve productive capacities, enterprise development and marketing to increase their incomes

Increase in poor rural people's productive capacities in rural areas

Increase poor ral people's benefits from market participation

Productivity enhancement & Resilience Building

Agribusiness & Livelihood Facilitation

Strengthening Institutional Delivery Systems

Project Management

Land and Infrastructure
Development

Farmers
Institutional Development

Capacity Building of Govt Staff

Adaptive Research

PIU
Provincial Backstopping

Production and Farm Management

Marketing Infrastructure & Equipment

& Alliances

Access to Financial Services

Strengthening Market Linkages

Advisory Group

PMU

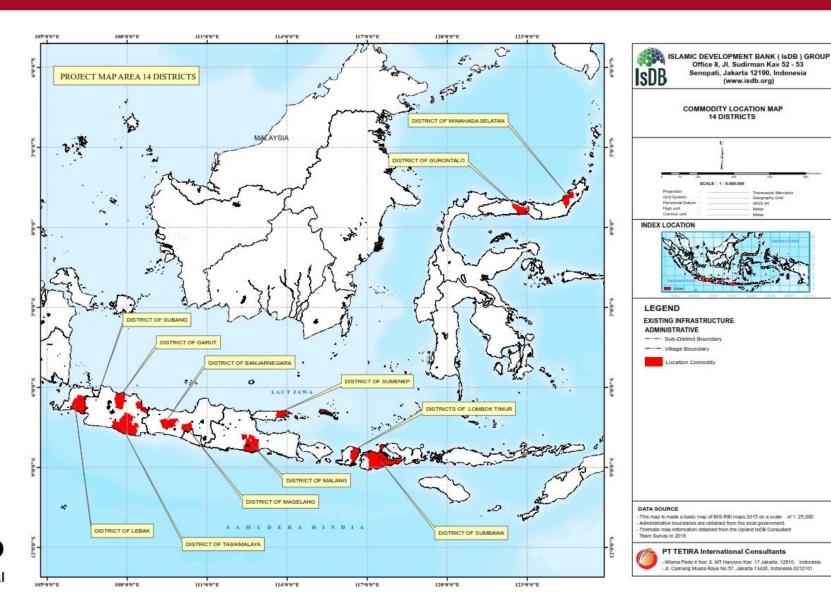
Consultancy & Technical Experts
Support







UPLAND Project Locaiton

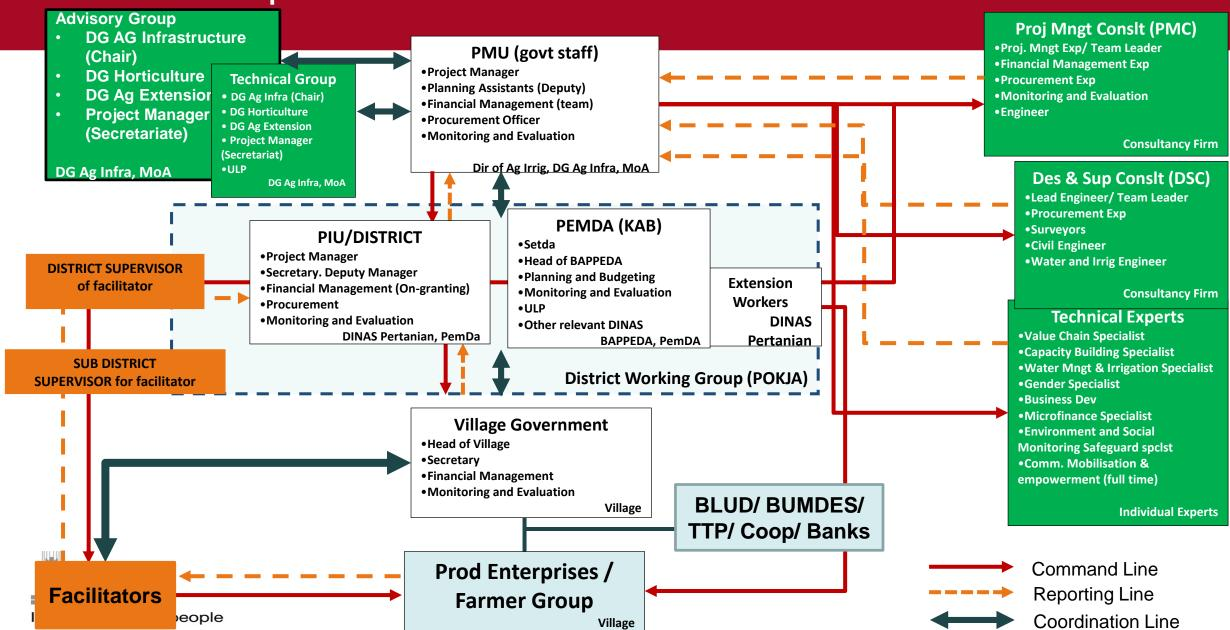








UPLAND Implementation Structure



UPLAND – Implementing & Financing Modalities

Total investment of US\$ 151.4 million over 5 years period

IDB USD 70 million – 46.2%

IFAD USD 50 million – 33.0%

Gol USD 17.1 million – 11.3%

Beneficiaries USD 14.0 million – 9.3%

- Common PMU/PIU & technical support under DG AIF, MoA
- Harmonise reporting & supervision
- Procurement: National Procurement Guidelines (as for IsDB will have further review on the national e-proc system)





Complementarity with EWSIP

EWSIP → integrated river basin management approach

- (i) improving water management both agricultural and non agricultural;
- (ii) improving water storage facilities and conveyance
- (iii) increasing resilience to climate change.

How EWSIP can strengthen UPLAND → INNOVATION!!

- Improving the engineering design standard to be more climate resilience
- Help improve water allocation planning and water conservation
- Reduce UPLAND erosion → benchmarking and monitoring of land use





TERIMA KASIH



