

Outline

Taguig waterways

Issues and concerns

- A. Informal settlers
- B. Solid waste
- C. Waste water
- D. Erosion

Actions Taken

TAGUIG CITY LENGTH OF RIVER/CREEK Bagumbayan River 1,700 m 15.00 m Mauling Creek 950 m 10.00 m Conga Creek 3,750 m 8.00 m Old conga Creek 1,400 m 5.00 m Hagonoy River 1,100 m 10.00 m at Dies Daang Kalabao Creel 2,750 m 10.00 m Sapang malaki creek 650 m 10.00 m Sapang Ususan Creek 1,720 m 10.00 m Maysapang Creek 10.00 m 420 m Commando Creek 300 m 5.00 m Pinagsama Creek 8.00 m 1,650 m 12 Palingon Creek 10.00 m 340 m Maricaban Creek 2,790 m 10.00 M **Pagadling Creek** 740 m 10.00 m Taguig River 50.00 m 3,000 m Tipas River 1,360 m 20.00 m Sukol Creek 17 800 m 10.00 m Daang Manunuso Creek 740 m 10.00 m Ibayo Creek 5.00 m 1,500 m Sto. Cristo Creek 400 m 10.00 m Panday Pira Creek 10.00 m 460 m.





Informal settlers along Taguig water ways

BARANGAY					
Calzada Tipas	Ibayo Tipas Creek				
Lower Bicutan	Mauling Creek	1500			
	Bautista St. Creek	75	14	1 59	
	Petron/kalinga waterways Ipil-ipil/V.P Cruz Creek	75	14	56 06	L. K.
	VP Cruz/Bougnavilla	50	12	48	
	Bougnavilla/Daisy	50	18	11/15/10 72	
	P5 Patricio cmpd. Creek	100	22	88	
	PUP Compound	250	58	232	
New Lower	Pio Felipe	100	30	120	
Bicutan	Villa-villa Conga	250	58	232	
	Padilla	150 1000	112	448	1
Maharlika	DOTC Magsaysay	250	34	136	1
South Signal	DOTC Magsaysay	200	AL AL	64	· A
	The Part of the Control of the Contr	-300	10		
Upper Bicutan	DOTC Magsaysay	750	24	96	
Fort Bonifacio	Maricaban creek	500	210	840	
Hagonoy	Dimasalang/Bagong Silang	249	49	196	
Central Bicutan	Also and the second	750	24	96	
Bagumbayan	Mauling/Joseph sitt	1000	175	600	
	Mauling/Adia/aguahan	300	70	280	
A S	Batisan	200	40	160	

Wawa	Tagrig river	300	71	284
	Daang kalabaw	1500		72 44
Napindan	Pasig/napindan river	1000	201	304
Bambang	Daang Kalabaw Taguig river	150		300
Palingón-tipas	Thave tipes Challe II OG	250	03	
Tailingoilletipas	Paingon river	1000	86	344
	Labasan River	2000		
Ligid Tipas	Panday Pira Creek	400 1250	31 68	1 <mark>2</mark> 4
Ibayo tipas	Labasan River	2000	<u>52</u>	208
	Ibayo Tipas Creek Sucol Creek	5 <mark>00</mark>	111 172	444 68
	Daang Paa Creek	500	40	2 36
Tuktukan	Taguig River	750	88	35 ²
Ususan	Taguig River Maysapang	1750	131	524 1228
Western Bicutan	Maricaban	2590	8 ₃₃	1328 3332
Pinagsama	Phase 1 & 2	1000	33 2	1328
	Panam/Heritage	500	150	600
Katuparan	Marikaban	500	156	624
North signal	Marikaban	1000	368	14 <mark>72</mark>
a min (in the same	Ibayo tipas Creek	250	170	680
2007	Total	30225	5172	20664









ACTIONS TAKEN 1.TAGUIG CITY Clean –up drives

Mayor Lani spearheads river clean-up



Hagonoy Creek (before the clean up drive)




Mayor Lani supports Taguig City River clean-up drive



LOVE CLEAN CITY Hagonoy Creek

Before After



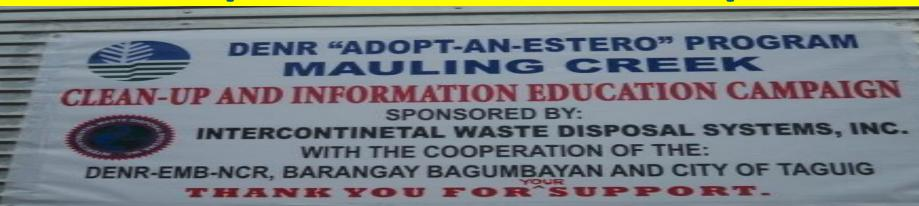
LIGID CREEK (REMOVAL OF WATER LILY)


BEFORE

AFTER



DENR Adopt an Estero Clean-up Drive






DENR Adopt an Estero Clean-up Drive "MAULING CREEK"




MORE CLEAN UP DRIVES AT THE HAGONOY CREEK



PINAGSAMA CREEK CLEAN UP DRIVE

BEFORE

AFTER



FLOOD CONTROL "REMOVAL OF WATER LILY AT C6"

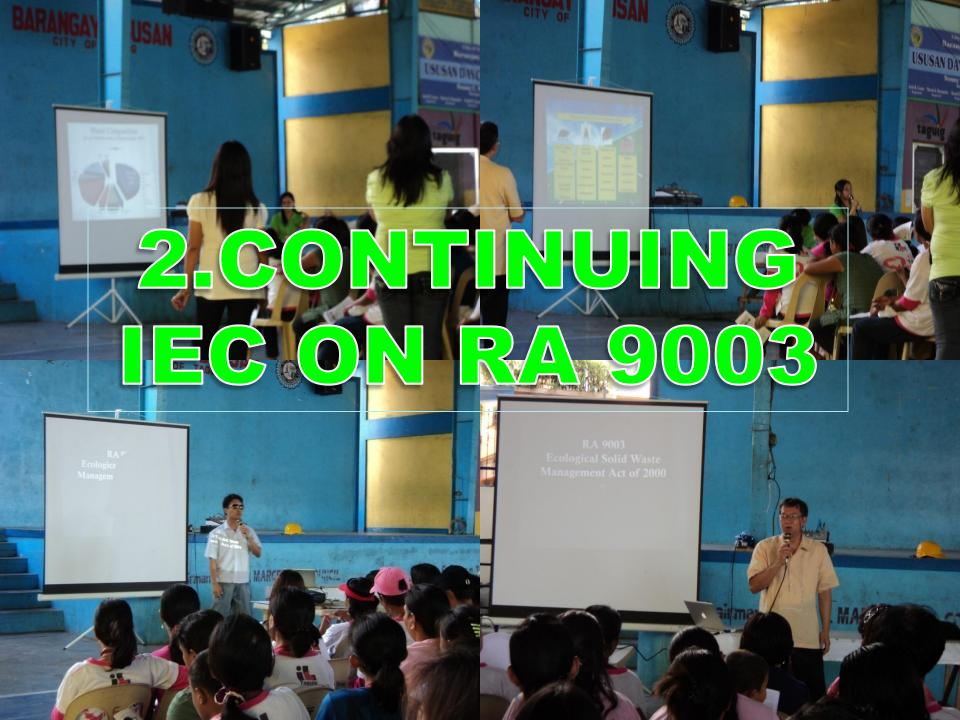


FLOOD CONTROL "REMOVAL OF WATER LILY AT C6"



2012 CALENDAR OF SYNCHRONIZED RIVER CLEAN-UP ACTIVITIES

	ZUIZ CALENDA	IN OF STINCHNONIZED	NIVER CLEAN-UP ACTIVITIES
	DATE	RIVER SYSTEM	WATERWAY/TRIBUTARY
1	January 14,2012		
2	January 28,2012	TAGUIG RIVER	TAGUIG RIVER/CATCH BASIN
3	February 11,2012	TAGUIG RIVER	TAGUIG RIVER
4	February 25,2012	TAGUIG RIVER	STA.ANA RIVER
5	March 10,2012	TAGUIG RIVER	TAGUIG RIVER
6	March 14,2012	TAGUIG RIVER	SAPANG USUSAN CREEK
1 1 1 1 1 1 1 1 1 1 1 1 1 1 1 1 1 1 1	April 14 2012	LAGUNA LAKE	
8	April 28,2012	LAGUNA LAKE	
9	May 12,20 12 17	LAGUNA LAKE	LABASAN RIVER
10	May 26,2012	LAGUNA LAKE	LABASAN RIVER
111	June 9,2012	TAGUIG CALZADA	TIPAS RIVER
		RIVER	1 1 1 1 1 1 1 1 1 1 1 1 1 1 1 1 1 1 1
12	June 23,2012	TAGUIG PALINGON	TIPAS RIVER
	元美兴以及	RIVER	
13	July 14, 2012	TAGUIG RIVER	PALINGON/CREEK
14	July 28, 2012	TAGUIG RIVER	DAAN MANUNUSO
15	August 11, 2012	TAGUIG RIVER	DAAN MANUNUSO
16	August 25, 2012	TAGUIG RIVER	IBAYO CREEK
17	September 8,2012	TAGUIG RIVER	IBAYO CREEK
18	September 22, 3012	TAGUIG RIVER	B.BAYAN RIVER
19	October 13, 2012	TAGUIG RIVER	TAGUIG RIVER
20	October 27,2012	TAGUIG RIVER	TAGUIG RIVER
21	November 10 2012	ASCIG RIVER	TAGUIG RIVER
<u> </u>	KUNCHIUCI 10,2012		The state of the s
22	November 24,2012	TAGUIG RIVER	TAGUIG RIVER



3.INSTALLATION OF TRASH TRAPS

The construction of trash traps to be placed in strategic areas along the esteros could pave the way for a faster and convenient salvaging of waterwastes with direct supervision from recipient Barangays of said trash traps. Funding for such project has already been made available thru the office of Hon. Senator Pia Cayetano in the amount of Two Hundred Thousand Pesos (P200,000.00).

So far, several trash traps have already been installed along Taguig River through the effort of the Lake and River Management Office.





THANK YOU!