

# Republic of the Philippines Department of Public Works and Highways Manila

#### PASIG RIVER FORUM

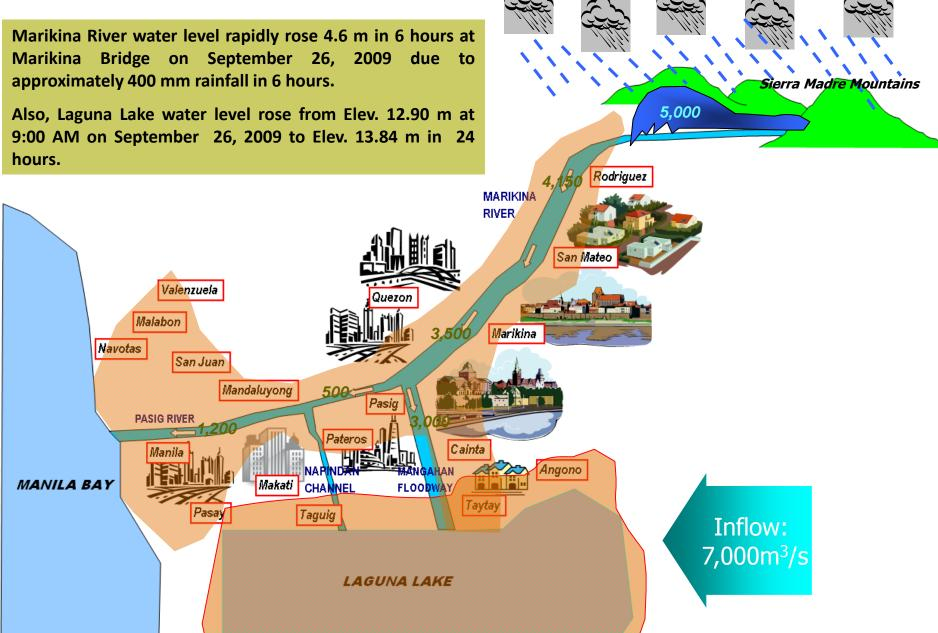
# Pasig-Marikina River Channel Improvement Project (PMRCIP)

#### 24 April 2012

This is not an ADB material. The views expressed in this document are the views of the author/s and/or their organizations and do not necessarily reflect the views or policies of the Asian Development Bank, or its Board of Governors, or the governments they represent. ADB does not guarantee the accuracy and/or completeness of the material's contents, and accepts no responsibility for any direct or indirect consequence of their use or reliance, whether wholly or partially. Please feel free to contact the authors directly should you have queries.

Flood in Pasig-Marikina-Laguna Lake Basin by "Ondoy"

(Unit: m³/s)



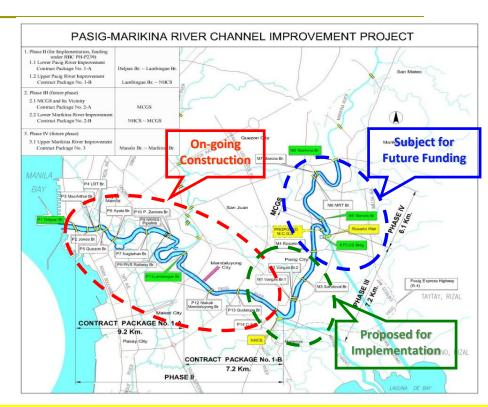
#### **Overall Pasig-Marikina River Channel Improvement Project**

Phase I - Detailed Design for the entire project (Delpan Bridge to Marikina Bridge) (Completed)

Phase II - Channel Improvement Works for Pasig River (Delpan Bridge to Napindan Channel)
(On-going Project)

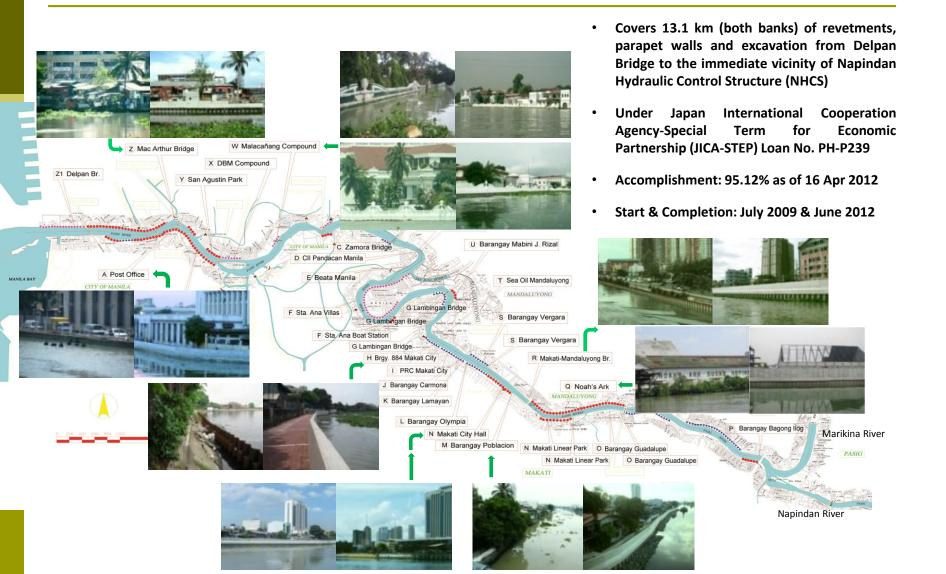
Phase III - Channel Improvement Works for Lower Marikina River including the Remaining Portions in Pasig River (Delpan Bridge to the immediate vicinity of Mangahan Floodway) (Proposed Project)

Phase IV - Channel Improvement Works for Upper Marikina River including the Marikina Control Gate Structure (MCGS) (Mangahan Floodway to Marikina Bridge) (Future Project)





#### **Phase II (Pasig River Channel Improvement)**



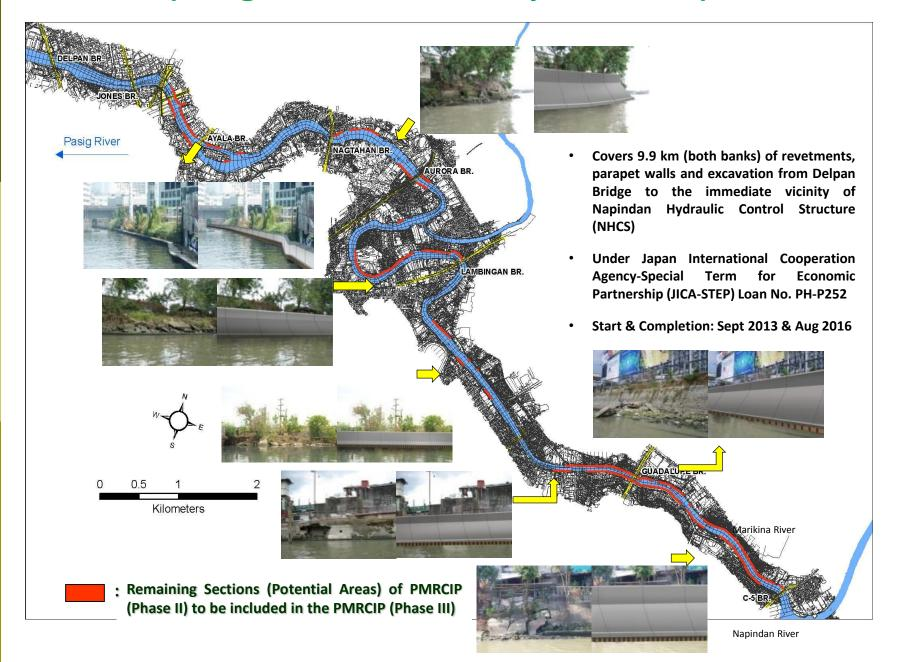
#### **Non-Structural Components**

Implementation of Information Campaign and Publicity (ICP) Activities:

- Project Launching in the 4 LGUs (Barangays and Schools)
- Project Promotion via TV and Radio Guestings
- Setting up of Information Center
- Photo Exhibits and Film Showing
- Participation in Various Environmental Awareness Activities



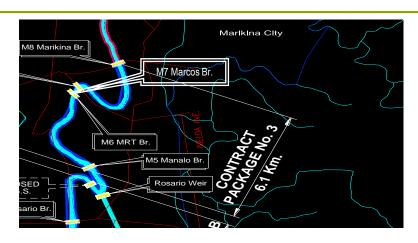
#### **Phase III (Pasig River Channel Improvement)**



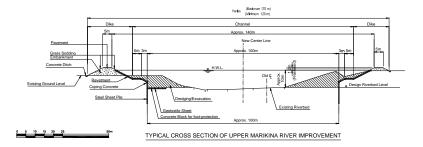
#### Phase III (Lower Marikina River Channel Improvement)



### Phase IV (Upper Marikina River Channel Improvement and Marikina Control Gate Structure)



**Upper Marikina River Channel Improvement** 



- Dredging/Excavation of Riverbed
- Earth Dike
- Concrete River Wall
- Boundary Bank



**Marikina Control Gate Structure (MCGS)** 

 To be implemented at a later period subject to a separate funding request

### **End of Presentation**