This is not an ADB material. The views expressed in this document are the views of the author/s and/or their organizations and do not necessarily reflect the views or policies of the Asian Development Bank, or its Board of Governors, or the governments they represent. ADB does not guarantee the accuracy and/or completeness of the material's contents, and accepts no responsibility for any direct or indirect consequence of their use or reliance, whether wholly or partially. Please feel free to contact the authors directly should you have queries.

Technical Demonstration of tools to create project specific web map to check adequacy of data

Benjamin Dorsey,

Outline

• What is GIS and why is it so important?


Software models - SAS vs FOSS and trade offs

Why use web GIS

Types of GIS Data and BBA

Data considerations for BBA

• Demo ArcGIS Online exercise and website




What is a GIS?

Core capabilities:

- Layers
- Visualization
- Qualitative and quantitative analysis
- GIS mapping adds meaning and context to data





How does it work? Why web GIS? FOSS vs SAAS



Apps



Portal

Manage Geographic Knowledge Control Access



Web Services


Data



GIS Servers Authoring tools



Ready-to-Use Content

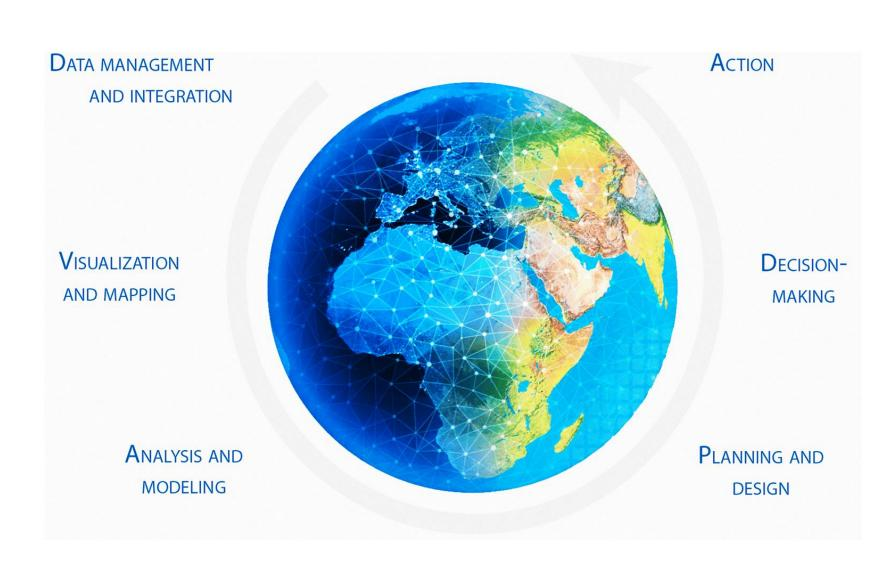


Why is it crucial?


GIS provides:


- Framework
- Process
- Shared situational awareness



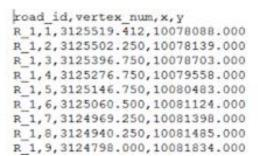


Data types in BBA













- Cell



Data considerations for BBA









Demo of online tools and making a map



Next week what is coming?

What to do when the data don't exist?

- Survey, Camera trap, LIK?
- Integration with Web GIS (Demo: Survey123)
- Communicating with Apps and Dashboards

Exercise – build your first dashboard

