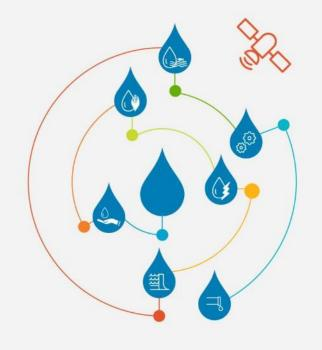
EARTH OBSERVATION INFORMATION SERVICES TO SUPPORT AGRICULTURAL PLANNING, MONITORING AND MANAGEMENT



Remco Dost eLEAF



This is not an ADB material. The views expressed in this document are the views of the author/s and/or their organizations and do not necessarily reflect the views or policies of the Asian Development Bank, or its Board of Governors, or the governments they represent. ADB does not guarantee the accuracy and/or completeness of the material's contents, and accepts no responsibility for any direct or indirect consequence of their use or reliance, whether wholly or partially. Please feel free to contact the authors directly should you have queries.



A dedicated programme for sustainable development: EO4SD

 EO4SD – Earth Observation for Sustainable Development: An ESA initiative for large-scale exploitation of satellite data in support of international development









 What EO-based information is most needed and how can it be used in Official Development Assistance (ODA) activities and working practice?















Setting the stage: world food production

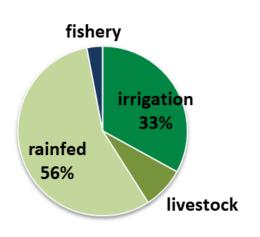
Farmers need to produce 70% more food by 2050

But can we and

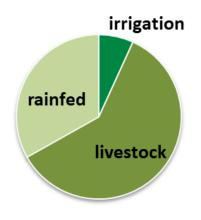
how?





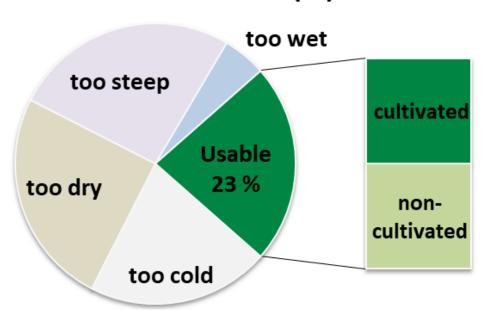


Food production (%)



Area (million ha)

Land reserve (%)









Role of Earth Observation

Agricultural productivity



Access to information

- Monitor the baseline, status and trends of production of agricultural areas
- Assess the status of agricultural production on a wide range of spatial and temporal scales.
- Provides historical and actual global information on a regular basis

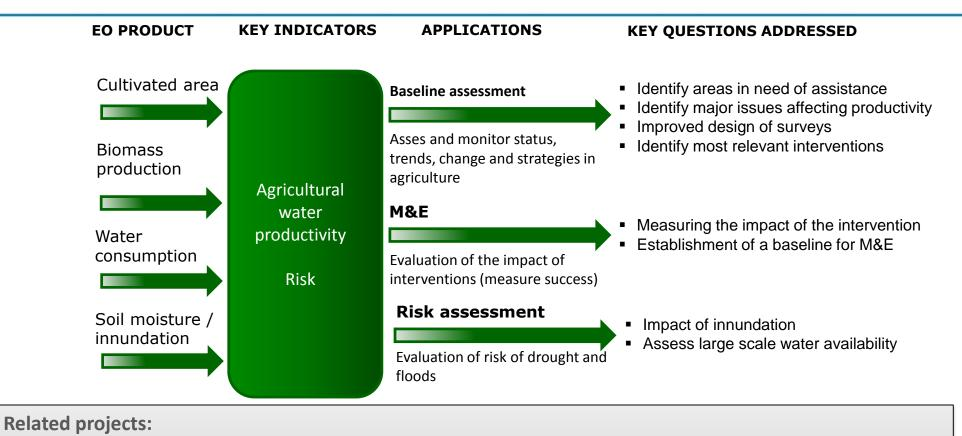








Multi-scale monitoring Service to assess food security and risk







Cambodia

Tonle Sap Poverty Reduction and Smallholder Development Project (TSSD)

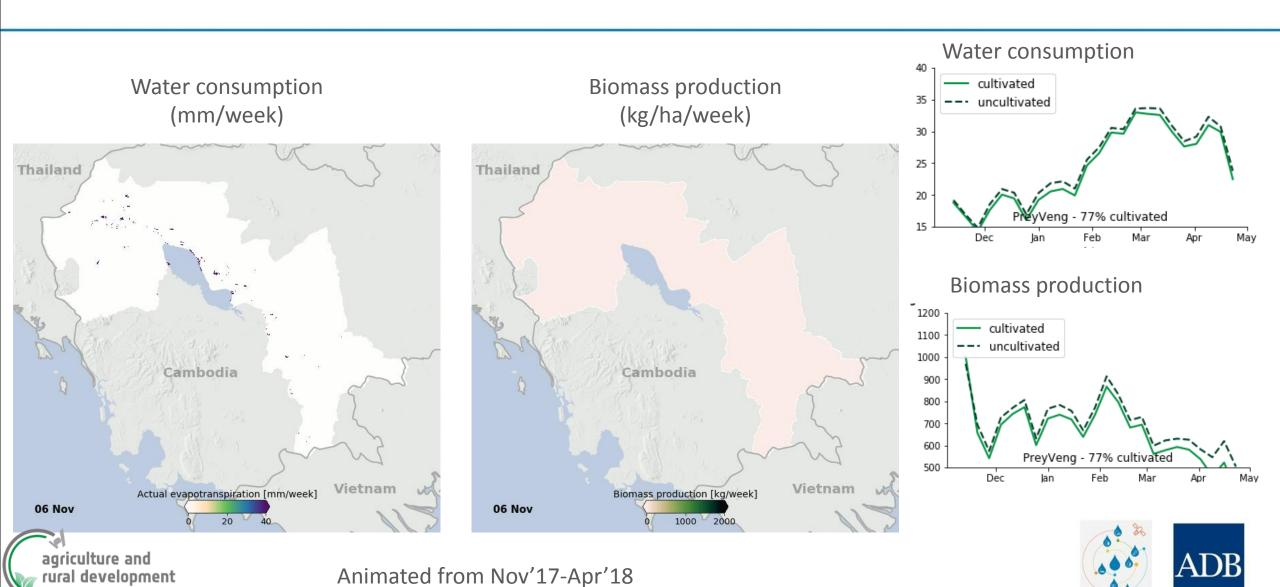
Strengthening Coordination for Management of Disasters Project (SCMD)

Climate –resilient rice commercialization sector development program (RICE SDP)

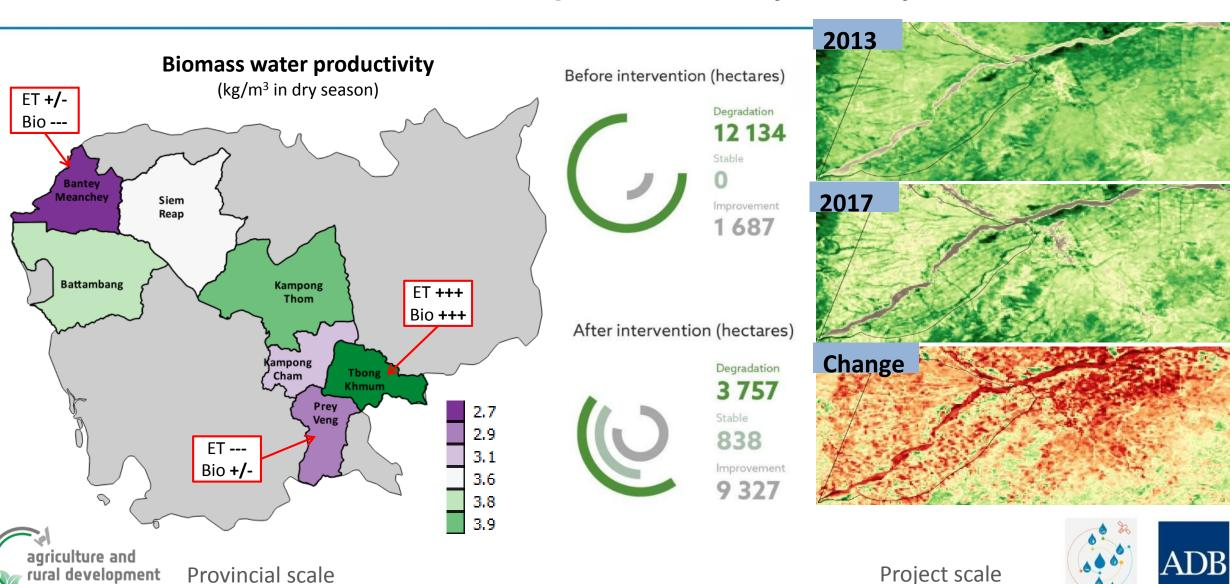




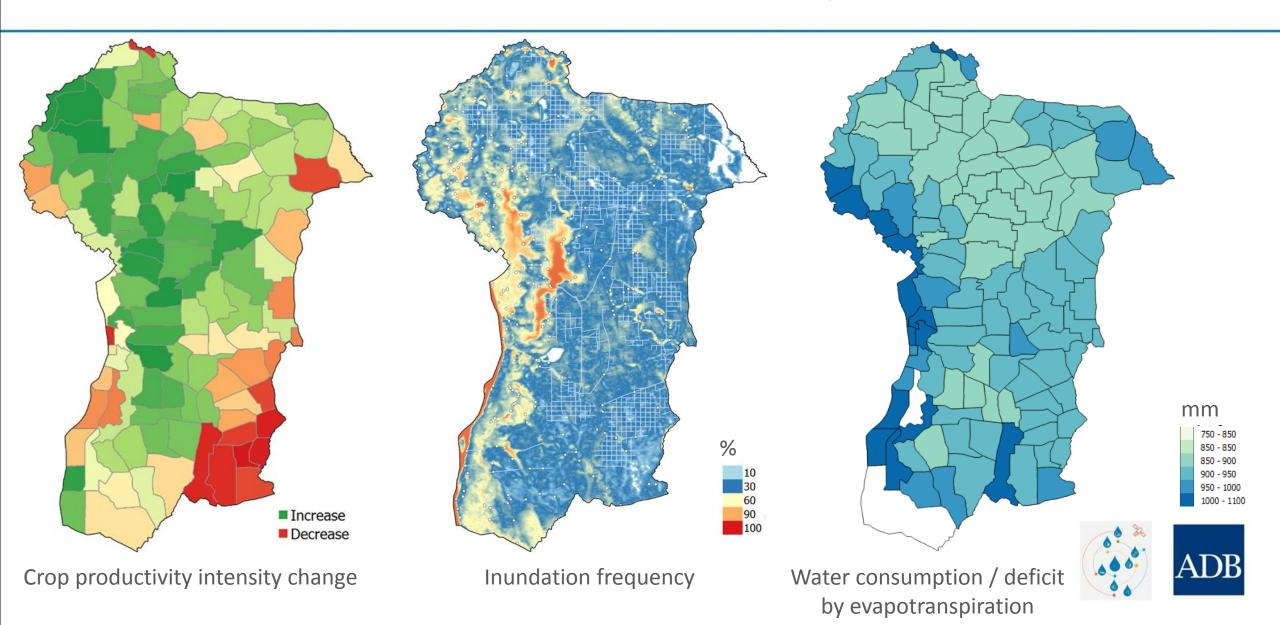
Base line - Weekly production data Cambodia



M&E - Water productivity analysis



Risk assessment – Country scale



How to obtain information?

Do it yourself

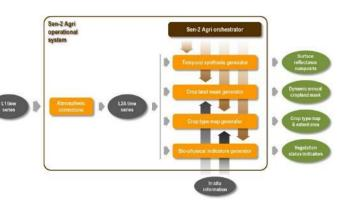
- Specialized software
- Online options (e.g., Google Earth Engine)
- Existing tools (e.g., Sen2Agri)
- Expertise needed
 - Capacity building



- Raw images
- Processed products (e.g. surface reflectance)
- Higher-level products
- Do they suit needs?

Get experts on board

- No need for processing facilities
- No need for image interpretation
- Direct access to required information
- Comes at a cost but possibly cheaper than setting it up















eo4sd.esa.int/agriculture

EUROPEAN SPACE AGENCY OVERVIEW PORTFOLIO CAPACITY CONSORTIUM CONTACT NEWS ABOUT E04SD



agriculture and rural development

earth observation for sustainable development







