

ADB Presentation HIGGINGALIANIES

This is not an ADB material. The views expressed in this document are the views of the author/s and/or their organizations and do not necessarily reflect the views or policies of the Asian Development Bank, or its Board of Governors, or the governments they represent. ADB does not guarantee the accuracy and/or completeness of the material's contents, and accepts no responsibility for any direct or indirect consequence of their use or reliance, whether wholly or partially. Please feel free to contact the authors directly should you have queries.


Gina Lopez April 24, 2012























River Warriors



ESTERO DE PACO VICINITY MAP 284000 284400 284800 Pasig River BARANGAY 829 ZONE 90 **BENIFICIARY AREA** BARANGAY 865 300 M FROM RIVER BANK BARANGAY 661 **CATCHMENT AREA** TOTAL EST. AREA = 56.25 HA (ONE SIDE) TOTAL EST. AREA = II2.5 HA (BOTH SIDES) = 1.700.000 SQ.M = 170 HAS. NO. OF HOUSEHOLDS = 9,413 NO. OF POPULATION = 38,011 NO. OF HOUSEHOLDS = 14.224 NO. OF POPULATION = 57,438 RIZAL PARK **ESTERO DE PACO** E KAHILUM ARANGAY 67 BARANGAY 880 BARANGAY 6 **SERVICE AREA** aco' **BARANGAY 669** 50 M FROM RIVER BANK BARANG BARANGAY 676 TOTAL EST. AREA BARANGA = 10.575 HA (ONE SIDE) = 21.15 HA.(BOTH SIDES) NO. OF HOUSEHOLDS = 1,770 NO. OF POPULATION = 7,146 BARANGAY 675 BARANGAY 670 BARANGAY 780 **LEGEND** BARANGAY 694 Road River System Municipality 1:12,000 0 60 120 BARANGAY 699 ALONEO BARANGAY 703

| RDO NO. 34 | PACO/PANDACAN/STA. ANA | | |
|-----------------------|-------------------------|--|--------------|
| | | DO No. | 37-03 |
| CITY/MUNICIPALITY: | MANILA/METRO MANILA | Effectivity date | 1-Mar-04 |
| RDO NO. 34 | PACO/PANDACAN/STALA | HA ! | |
| | DO No. | | 37-03 |
| CITY/MUNICIPALITY: | MANILA/METRO MANILA | Effectivity date | 1-Mar-04 |
| BAKANGAY: 0// | ZUNE: /4 | | |
| | | CLASSI- | 4TH REVISION |
| STREET/SUBDIVISION | VICINITY | FICATION | ZV/SQ.M. |
| BATUTE | EST. DE PACO-CRISTOBAL | RR | 4,040.00 |
| CRISTOBAL | ROTONDA ZULUETA | CR | 11,070.00 |
| CHEVAS | IN THANG KAWAYAN-PAZ | - RR | 4.040.00 |
| LACTAO | EST. DE PACO-CRISTOBAL | RR | 4,040.00 |
| PAZ | SAN GREGORIO-QUIRINO AV | RR | 5,100.00 |
| PAZ | SAN GREGORIO-QUIRINO AV | CR: | 13,125.00 |
| MIEC ON HIDING AVENUE | потумна раз | UB | 23, 400 00 |
| SAN GREGORIO | EST. DE PACO-PAZ | RR | 6,060.00 |
| ULILANG KAWAYAN | EST. DE PACO-END | CR | 8,820.00 |
| UN AVENUE | EST DE PACO-ROTONDA | CR | 48,750.00 |
| UN AVENUE | EST DE PACO ROTONDA | Ī | 33,750.00 |
| UN AVENUE | EST DE PACO-ROTONDA | RC | 48,750.00 |
| ZULUETA | CRISTOBAL-PAZ | RR | 4,040.00 |
| | | The state of the s | |

Simple Benefit Calculation

Benefit to the Land Owners Benefit to the Government

Total Area: 668,250 sq., Meters

Less Road

and Common Areas: 133,650

Residential and Com Area: 534,600

Land Value Increase:

Ave. Land Value in Affected Area: 7,000/sq.m

Value After 20 years: 50,000/sq. meter

Gain in Value: 42,000/sq. meter Average Land Size: 50 sq. meters

Ave. Benefit per Land Owner: P2,100,000

TOTAL BENEFITS FOR Land Owners: p22,453,200,000 after 20 years

Land Tax:

Ave. Increase in Value in 20 Years

42,000/20= 2,100

2,100x534,600= 1,122,660,000

1,122,660,000* 2.5%= P28,000,000/year

28,000,000 x 20= **561,330,000**

Real Estate Tax:

Ave. Increase in value of Real Estate

Structures in 20 years= 75,000-15,000/20 =3,000

3,000 x 534,600= 1,603,800,000

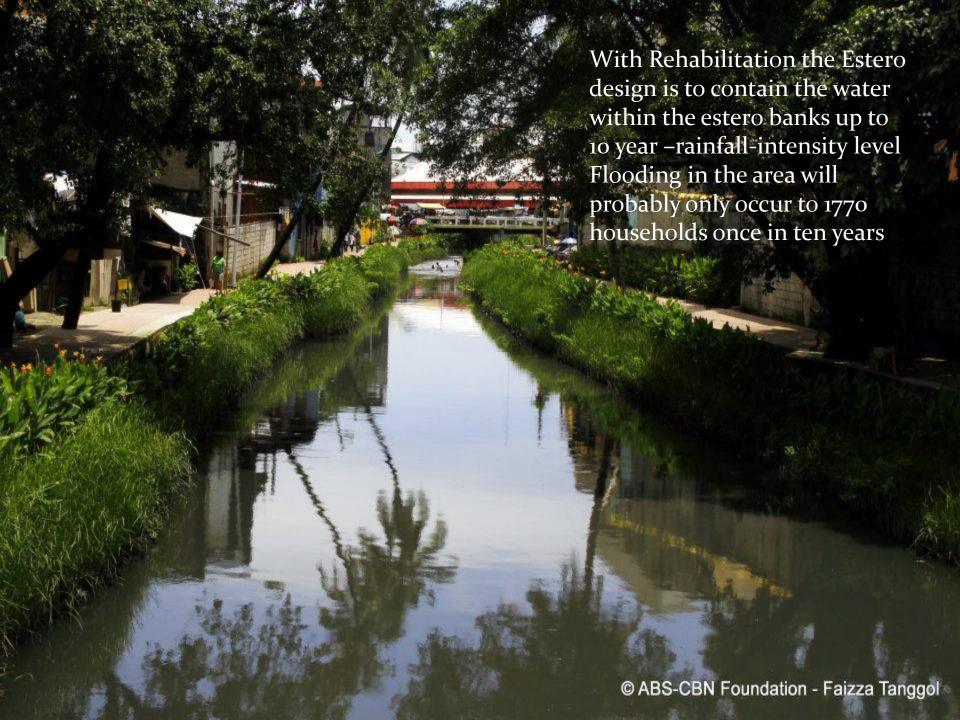
1,603,800,000 *2.5%= 40,095,000

40,095,000 x20= **P801,900,000**

TOTAL BENEFIT FOR GOVERNMENT FOR

20 YEARS: 1,363,230,000









Each household looses an average of P₃,500 for temporary transfer to other locations, repairs and clean-up, and income loss due to failure to report for work, every flood incidence.

What Paco Residents do not have to Spend

| Flood Occurence | Affected Households | Per Year | Amount of Damage for 20 years |
|--------------------------------|------------------------|------------|-------------------------------------|
| One -Year Rainfall Intensity | 1,770 | 6,195,000 | 123,900,000.00 |
| Three -Year Rainfall Intensity | 4,500 | 15,750,000 | 94,500,000.00 |
| Total | 6,270 | | 218,400,000.00 |

Recreational Value

Paco Residents do not have to go to a faraway park or seaside to take a leisurely walk and relax

Recreational Value Of Estero de Paco



• A sample pre-survey questionnaire taken from 7,000 households living within 200 meters from the 2.7 km Estero de Paco revealed that they save about P180 a month from not going to other places to relax



What Paco Residents do not Have to Spend

| Number of Households | Average Savings/month | Savings /year | 20 Years Savings |
|-------------------------|--------------------------|---------------|------------------|
| 6,270 | 180 | 13,543,200.00 | 270,864,000.00 |

HEALTH

Maybe it is psychological due to more healthy environment. But there is a significant improvement in health of Residents along the Estero

Health Benefits of Estero de Paco Development

 A sample pre-survey questionnaire taken from 7,000 households living within 200 meters from the 2.7 km Estero de Paco, 85% of the respondents revealed that they spent about P2,659 before Estero Clean-up and P1,840 for a savings of P819 a month



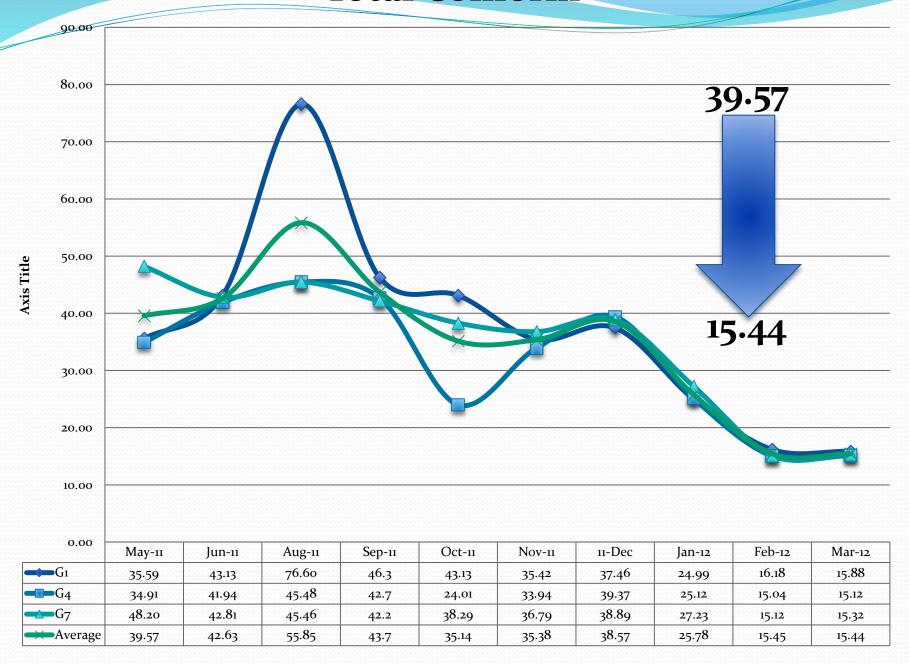
What Paco Residents do not Have to Spend

| 85% of the Number of Households | Average Medical Savings/mont h per household | Savings /year | 20 Years Savings |
|------------------------------------|--|---------------|------------------|
| 5,078 | 819 | 49,913,463.60 | 998,269,272.00 |





Total Coliform



Other Benefits

Reduced Crime Incidence: A sample of 7 barangays out of 16 in the Estero de Paco revealed a 40% reduction in crime incidence in the area based on the barangay blotter.

Increased Employment Opportunities: After an urban river Rehabilitation, increase in economic activities follow and employment opportunities increase by at least 300% over a 20 year period.

Estero de Paco Residents'Perceptions on the Benefits of the Estero de Paco Rehabilitation


| Perceived Benefits of Residents of Paco | Agree | Disagree |
|--|-------|----------|
| Feel Less Sick | 89% | 11% |
| Lower Medical Expenses | 85% | 15% |
| Community Pride | 97% | 3% |
| Happier Community | 97% | 3% |
| Stronger Unity | 96% | 4% |
| Feel Safer | 89% | 11% |
| Motivation to Clean Up | 97% | 3% |
| Greater Peace of Mind | 97% | 3% |
| Getting More Exercise | 100% | ο% |
| Greater Life Satisfactopn | 97% | 3% |

Total Benefits

The River is a very important component of a city's growth. There is no way of accurately measuring the total value of bringing it back to life. There are only some which we can project for 20 years and quantify:

| | For the Residents | For the Government |
|--|---------------------|--------------------|
| Land Value | p22,453,200,000.00 | |
| Land Tax | | P561,330,000.000 |
| Real Property Tax (Buildings) | | P801,900,000.000 |
| Savings from Less Flooding | P218,400,000.00 | |
| Recreational Value | P270,864,000.00 | |
| Savings from Decreased Medical Expenses | P998,269,272.00 | |
| TOTAL | P 23,940,733,272.00 | P1,363,230,000.00 |

Before

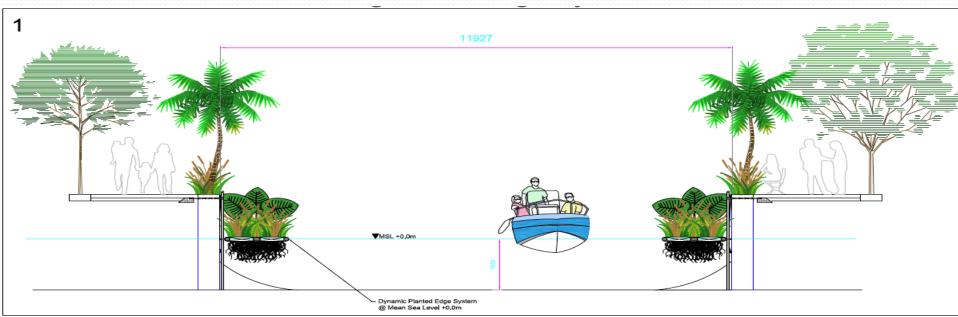


High Water Level

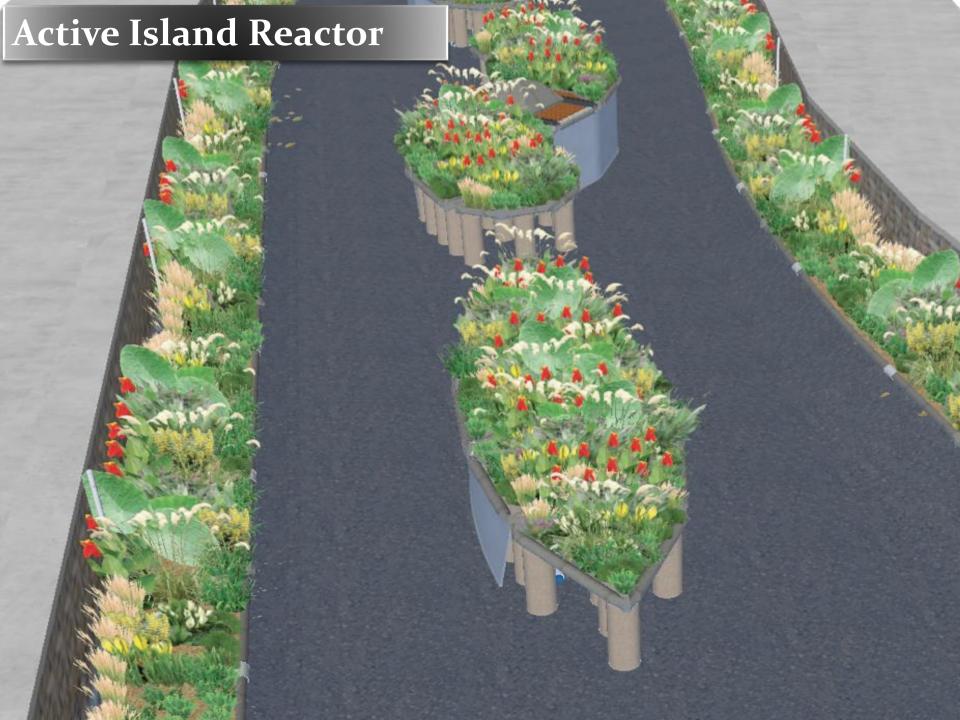


FLOATING ACTIVE EDGE® TECHNOLGY

- Prevents flooding, > 50% more cross sectional area, half the water velocity.
- Bioremediation area increased by 10 times.
- Rapid implementation Scottish technology.
- No construction below water level.

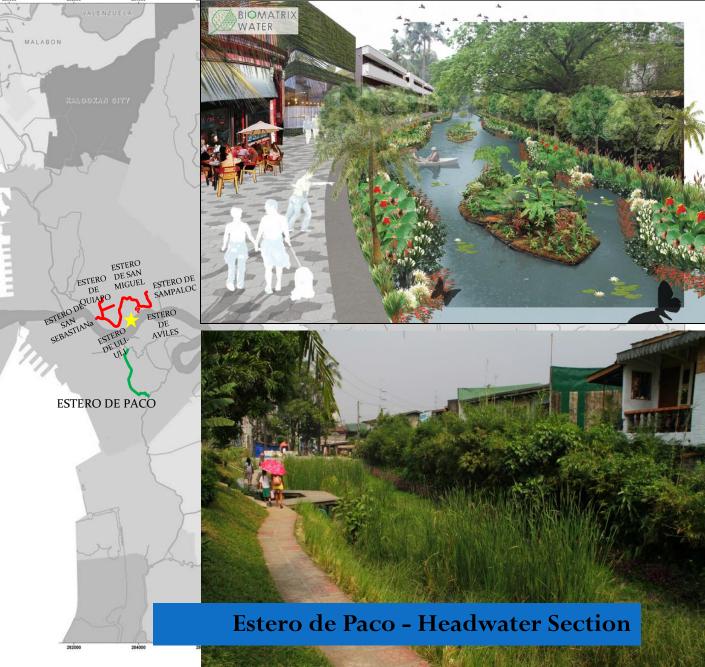


Typical adda profile @ MSL ±0.0m Scale 1:40

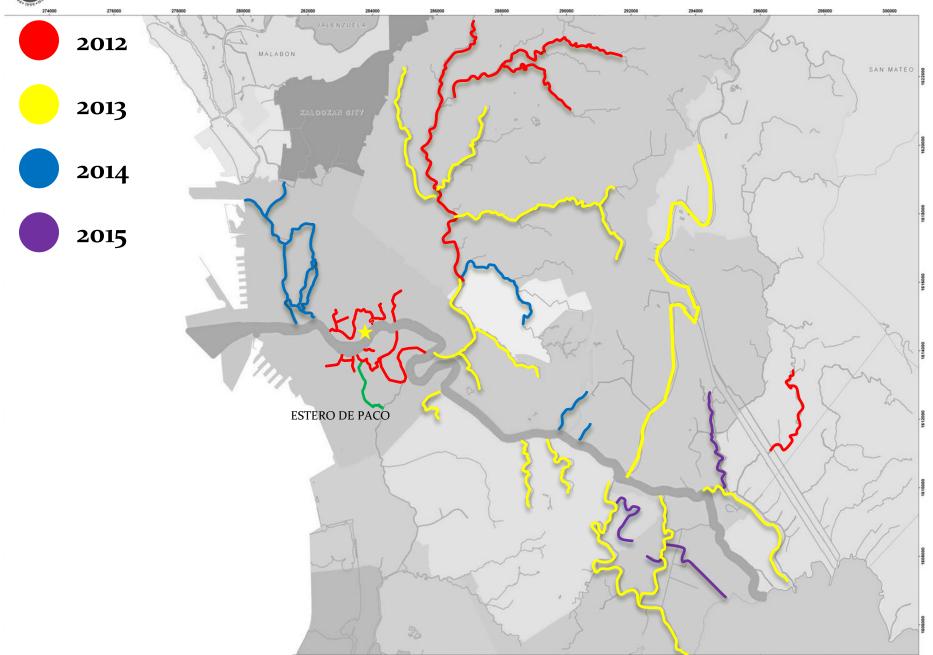
















Estero de Aviles (RMMW-EDAVI-03)

City of Manila

Length = 503.08 mAve. Width = 6.02 m

Ave. Depth = Estimated = 28

of ISF

Proposed Development:

- 1. Dredging / Desilting Works
- 2. Bank Improvement
- 3. Surface Artificial Island Reactor
- 4. Floating Active Edge
- 5. Linear Park Development

Year of Implementation: 2012

ESTIMATED COST: **PHP 16,150,908.82**







Estero De Uli-Uli (RMMW-EDU-02) City of Manila

Length = 596.83 mAve. Width = 8.39 m

Ave. Depth =

Estimated = 806

of ISF

Proposed Development:

- 1. Dredging / Desilting Works
- 2. Bank Improvement
- 3. Surface Artificial Island Reactor
- 4. Floating Active Edge
- 5. Linear Park Development

Year of Implementation: 2012

Estimated Cost: PHP 24,096,199.33







Estero De Quiapo (RMMW-EDQ-04)

City of Manila

Length = **745.20 m** Ave. Width = **13.71 m**

Ave. Depth =

Estimated = 1052

of ISF

Proposed Development:

- 1. Dredging / Desilting Works
- 2. Bank Improvement
- 3. Surface Artificial Island Reactor
- 4. Floating Active Edge
- 5. Linear Park Development

Year of Implementation: 2012

Estimated Cost: PHP 30,180,903.20







Estero De San Sebastian (RMMW-EDSS-05)

Length = 377.53 m

Ave. Width = 10.04 m

Ave. Depth =

Estimated = 40

of ISF

Proposed Development:

- 1. Dredging / Desilting Works
- 2. Bank Improvement
- 3. Surface Artificial Island Reactor
- 4. Floating Active Edge
- 5. Linear Park Development

Year of Implementation: 2012

Estimated Cost: PHP 14,351,558.64







Estero De Sampaloc (RMMW-EDSAM-06)

Length = 1139 mAve. Width = 15.90 m

Ave. Depth =

Estimated = 82

of ISF

Proposed Development:

- 1. Dredging / Desilting Works
- 2. Bank Improvement
- 3. Surface Artificial Island Reactor
- 4. Floating Active Edge
- 5. Linear Park Development

Year of Implementation: 2012

Estimated Cost: **PHP 44,272,507**







Estero De Valencia (RMMW-EDVAL-07)

City of Manila

Length = 1121.73 mAve. Width = 7.71 m

Ave. Depth =

Estimated = 200

of ISF

Proposed Development:

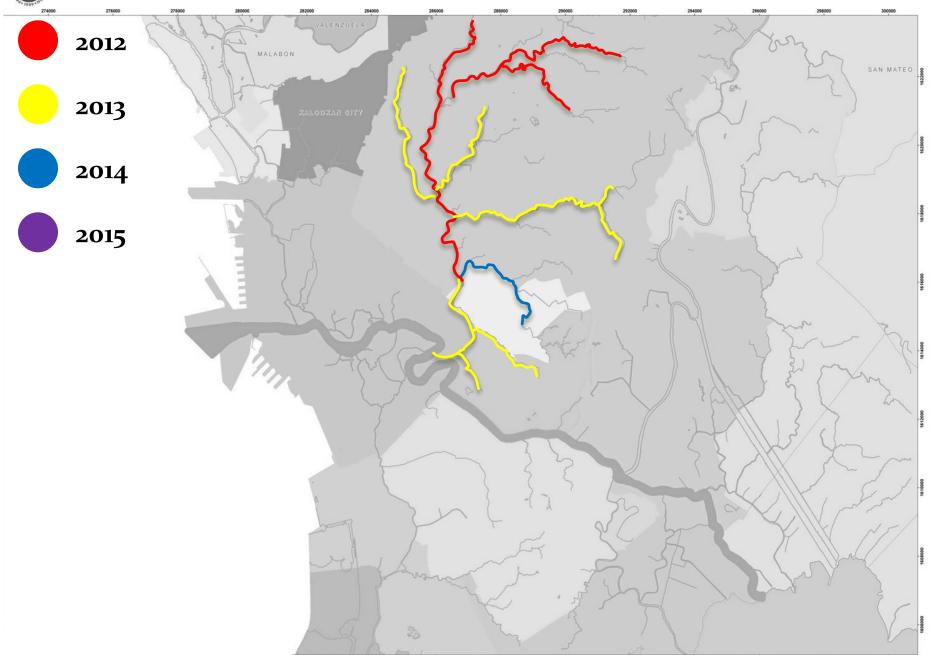
- 1. Dredging / Desilting Works
- 2. Bank Improvement
- 3. Surface Artificial Island Reactor
- 4. Floating Active Edge
- 5. Linear Park Development

Year of Implementation: 2012


Estimated Cost: **PHP 44,204,867.87**







Quezon City





Estero de San Francisco (RMMW-EDSF-25)

Quezon City

Length = **4235.00** m Ave. Width = **20.00** m

Ave. Depth =

Estimated = 100

of ISF

Proposed Development:

- 1. Dredging / Desilting Works
- 2. Bank Improvement
- 3. Surface Artificial Island Reactor
- 4. Floating Active Edge
- 5. Linear Park Development

Year of Implementation: 2015

Estimated Cost: **Php 209,989,723.96**







Estero de Culiat (RMMW-EDCUL-26)

Quezon City

Length = 3088.00 mAve. Width = 6.00 m

Ave. Depth = Estimated = 40

of ISF

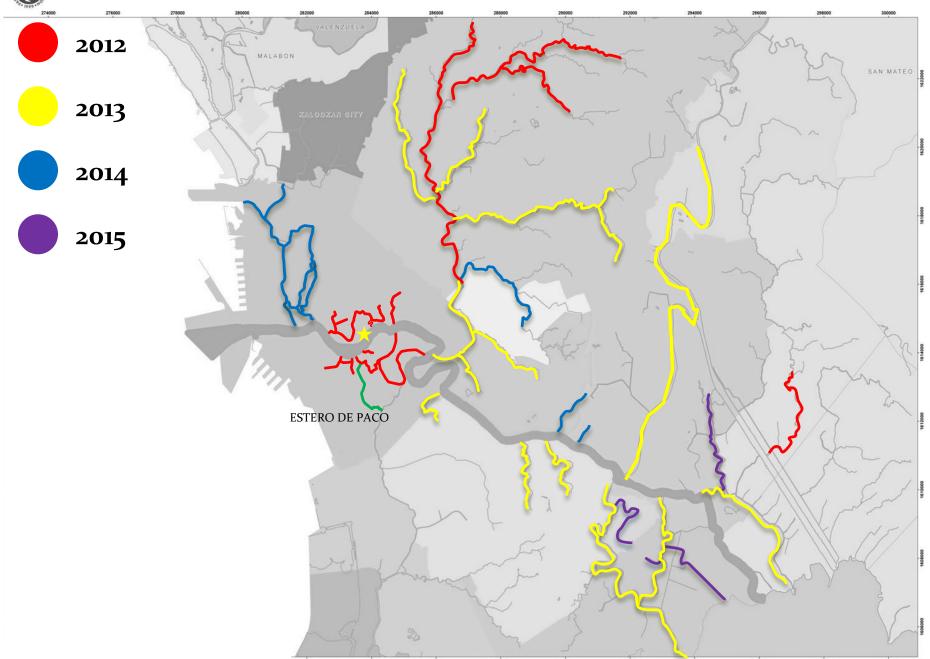
Proposed Development:

- 1. Dredging / Desilting Works
- 2. Bank Improvement
- 3. Surface Artificial Island Reactor
- 4. Floating Active Edge
- 5. Linear Park Development

Year of Implementation: 2015 Estimated Cost: Php 113,048,393.13







San Juan and Mandaluyong





Maytunas Creek (RMMW-MCR-30)

City of San Juan

Length = 2900.00 mAve. Width = 2.00 m

Ave. Depth = Estimated = 31

of ISF

Proposed Development:

- 1. Dredging / Desilting Works
- 2. Bank Improvement
- 3. Surface Artificial Island Reactor
- 4. Floating Active Edge
- 5. Linear Park Development

Year of Implementation: 2016

Estimated Cost: Php95,049,578.58







Ermitanyo Creek (RMMW-ECR-31)

City of San Juan

Length = **5508.00 m** Ave. Width = **14.00 m**

Ave. Depth =

Estimated = 520

of ISF

Proposed Development:

- 1. Dredging / Desilting Works
- 2. Bank Improvement
- 3. Surface Artificial Island Reactor
- 4. Floating Active Edge
- 5. Linear Park Development

Year of Implementation: 2016

Estimated Cost: **Php241,824,153.34**



Makati





Guadalupe Nuevo Creek

Length = 2373 mAve. Width = 4.27 m

Ave. Depth = Estimated =

of ISF

Proposed Development:

- 1. Dredging / Desilting Works
- 2. Bank Improvement
- 3. Surface Artificial Island Reactor
- 4. Floating Active Edge
- 5. Linear Park Development

Year of Implementation: 2013

Estimated Cost:







Balisampan Creek

Length = 1931 mAve. Width = 9.208 m

Ave. Depth = Estimated =

of ISF

Proposed Development:

- 1. Dredging / Desilting Works
- 2. Bank Improvement
- 3. Surface Artificial Island Reactor
- 4. Floating Active Edge
- 5. Linear Park Development

Year of Implementation: 2013

Estimated Cost:



Taguig





Pateros-Taguig River

Length = 9339 mAve. Width = 23.91 m

Ave. Depth =

Estimated = 600

of ISF

Proposed Development:

- 1. Dredging / Desilting Works
- 2. Bank Improvement
- 3. Surface Artificial Island Reactor
- 4. Floating Active Edge
- 5. Linear Park Development

Year of Implementation: 2015

Estimated Cost:





