













Best Practices for Restoring and Rehabilitating Ecosystem Services in Wetlands: Examples from the United States

EAAFP 11TH MEETING OF PARTNERS (MOP11)
BRISBANE, AUSTRALIA
14th March 2023

Fred Wurster

Hydrologist
U.S. Department of Interior - ITAP













Management Strategies Benefiting Wetland Ecosystem Services

- Establish Protected Wetland Areas
- Adaptive Management of Protected Wetlands
- Wetland Restoration using Nature Based Solutions














Disturbance to Wetlands: Drainage Ditches















Disturbance to Wetlands: Canal Construction















Disturbance to Wetlands: Water Diversion
















Disturbance to Wetlands: Dam Construction















Disturbance to Wetlands: Dike / Levee Construction















Disturbance to Wetlands: Road Construction















YEAR	WETLAND HECTARES IN U.S. Continental U.S. (Lower 48)
1780	~ 89,000,000
1980	~ 42,000,000

~ 5% of land area in Lower 48 is wetland in the 1980s













Management Strategies Benefiting Wetland Ecosystem Services

- Establish Protected Wetland Areas
- Adaptive Management of Protected Wetlands
- Wetland Restoration using Nature Based Solutions













Protecting Wetlands: National Wildlife Refuge System

- Established 1903
- 567 Refuges in U.S.
- ~ 38,500,000 hectares
- ~ 4% U.S. Land Area
- Include all types of wetland ecosystems found in the U.S. and Territories







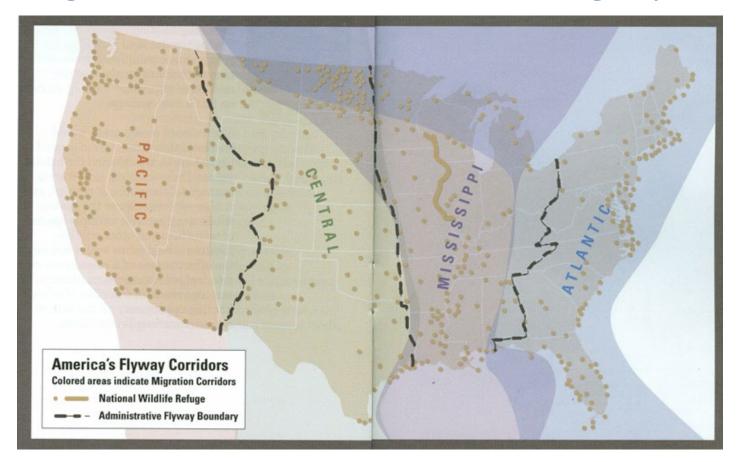








Protecting Wetlands: National Wildlife Refuge System








































































Management Strategies Benefiting Wetland Ecosystem Services

- Establish Protected Wetland Areas
- Adaptive Management of Protected Wetlands
- Wetland Restoration using Nature Based Solutions













Common Adaptive Management Strategies on Refuges

- Invasive Species Management
- Moist Soil Management
- Prescribed Fire

Cooperative Farming Agreements



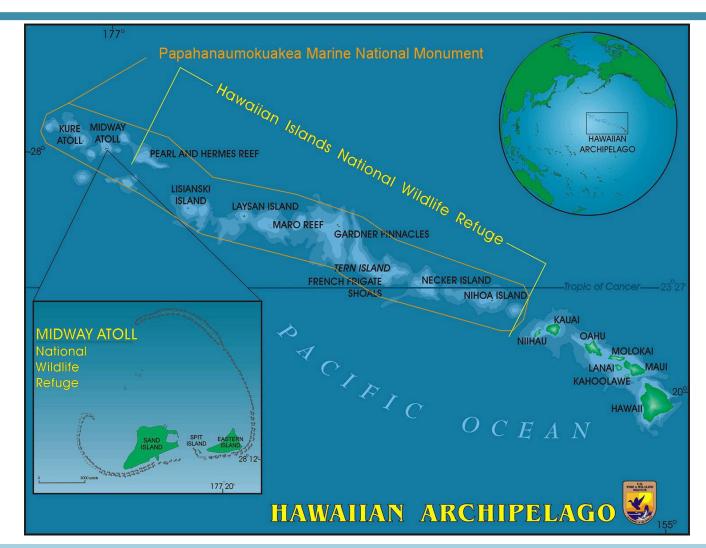






















































































Moist Soil Management: Hanalei NWR, Kauai





Credit: Chadd Smith USFWS













Endangered Waterbirds of Hawai'i









Credit: Chadd Smith USFWS













Wetland Loss Forces Waterbirds to Occupy Marginal Habitat















Opportunities To Create Waterbird Habitat in Old Rice Fields















Treat Old Rice Fields with Mechanical Disturbance and Flooding





Expose

Mineral

Soils

Credit: Chadd Smith USFWS














Germination of Preferred Wetland Plants from Seedbank
















Germination of Preferred Wetland Plants from Seedbank





Credit: Chadd Smith USFWS













Water Management for Vegetation and Habitat Diversity



Credit: Chadd Smith USFWS













Improve Habitat for Endangered Hawaiian Waterbirds







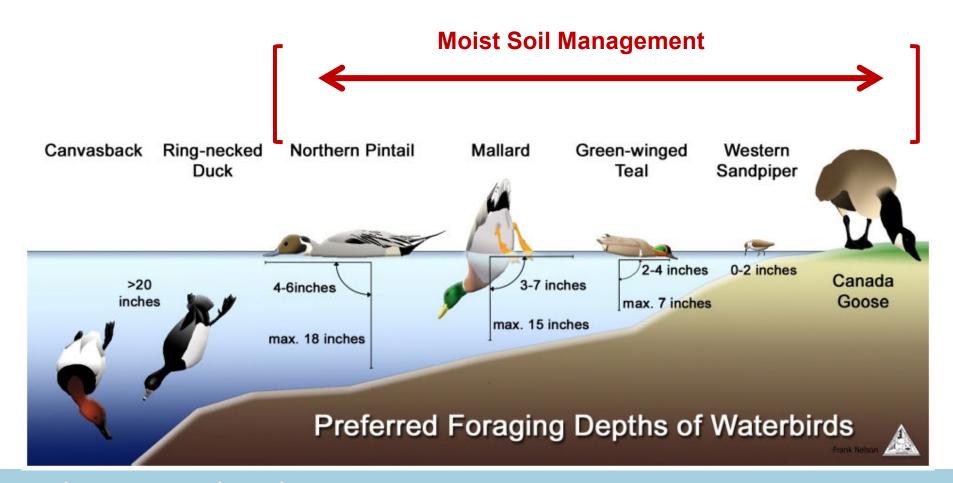








Moist Soil Management Applied for a Variety of Waterbirds













































Credit: USFWS Mountain-Prairie Region













Management Strategies Benefiting Wetland Ecosystem Services

- Establish Protected Wetland Areas
- Adaptive Management of Protected Wetlands
- Wetland Restoration using Nature Based Solutions



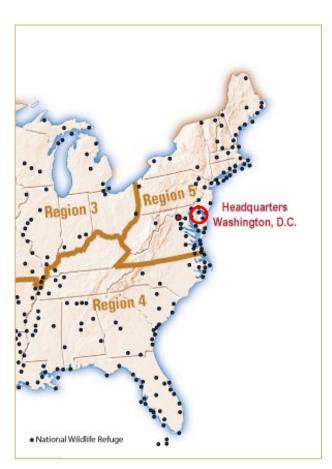






































































Credit: Joseph Smith (USFWS) & Larry Niles














Disturbance to Delaware Bay Wetlands: Salt Hay Farming
















Disturbance to Delaware Bay Wetlands: Salt Hay Farming







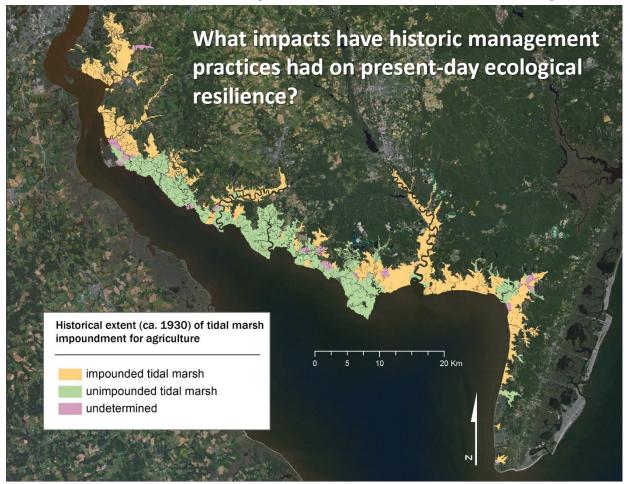








Disturbance to Delaware Bay Wetlands: Salt Hay Farming









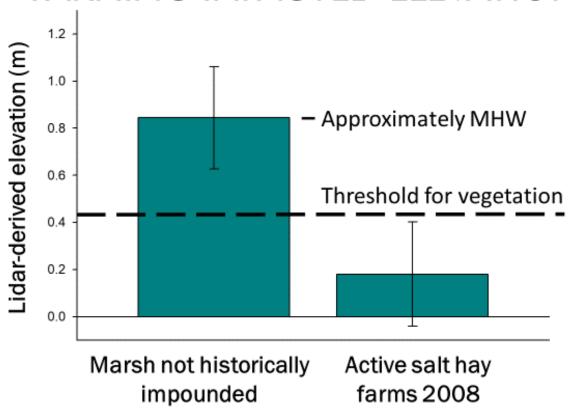






Disturbance to Delaware Bay Wetlands: Land Subsidence

FARMING IMPACTED ELEVATION



Credit: Joseph Smith (USFWS) & Larry Niles













Disturbance to Delaware Bay Wetlands: Hurricane Sandy 2012

































Credit: Bart Wilson (USFWS)















Credit: Bart Wilson (USFWS)















Credit: Bart Wilson (USFWS)













Beach Restoration: Cape May NWR, New Jersey















Beach Restoration: Cape May NWR, New Jersey















Beach Restoration: Beach Clean Up
















Beach Restoration: Sand Placement
















Beach Restoration: Before and After







Credit: Joseph Smith (USFWS) & Larry Niles






























Credit: Joseph Smith (USFWS) & Larry Niles



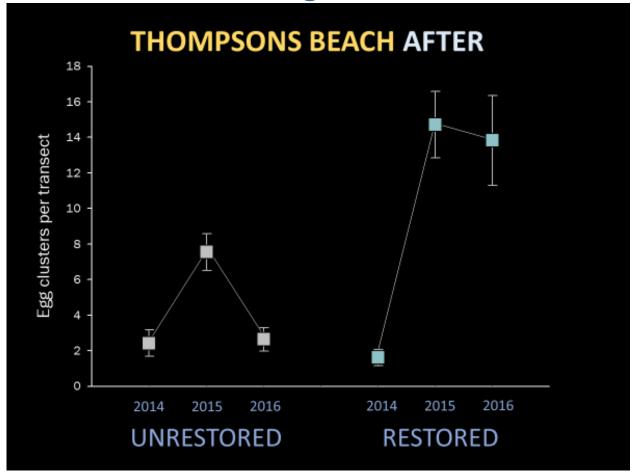














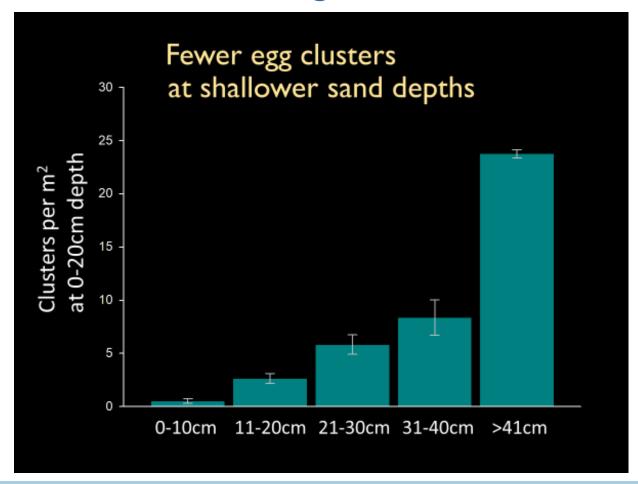














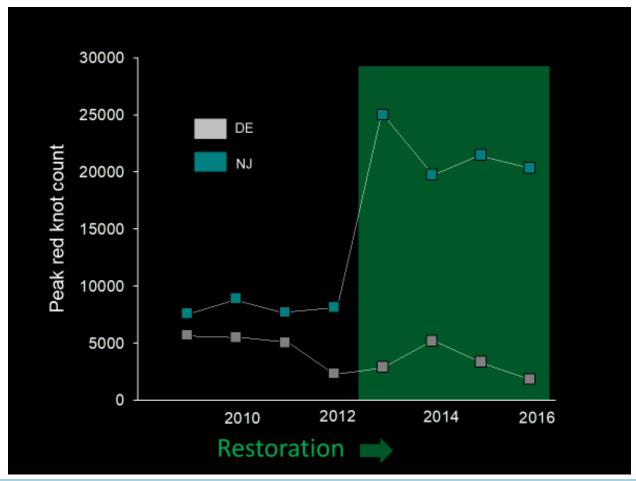












Credit: Joseph Smith (USFWS) & Larry Niles













Beach Restoration: Cape May NWR, New Jersey















Beach Restoration: Cape May NWR, New Jersey















Management Strategies Benefiting Wetland Ecosystem Services

- Establish Protected Wetland Areas
- Adaptive Management of Protected Wetlands
- Wetland Restoration using Nature Based Solutions



THANK YOU

Fred Wurster
Hydrologist
U.S. Fish and Wildlife Service
fred wurster@fws.gov

Joseph Smith, PhD Wildlife Biologist E.B. Forsythe NWR, New Jersey joseph smith@fws.gov

Larry Niles, PhD
American Littoral Society

Chadd Smith Engineering Equipment Operator Ridgefield NWR, Washington Bart Wilson, PhD Geomorphologist U.S. Fish and Wildlife Service

Kevin Holcomb Wildlife Biologist Chincoteague NWR, Virginia

Kelley Van Druten Wildlife Biologist Coastal North Carolina Refuge Complex

Disclaimer: The views expressed on this document are those of the author/s and do not necessarily reflect the views and policies of the Asian Development Bank (ADB) or its Board of Governors or the governments they represent. ADB does not guarantee the accuracy of the data included in this publication and accepts no responsibility for any consequence of their use. By making any designation of or reference to a particular territory or geographic area, or by using the term "country" in this document, ADB does not intend to make any judgments as to the legal or other status of any territory or area.